
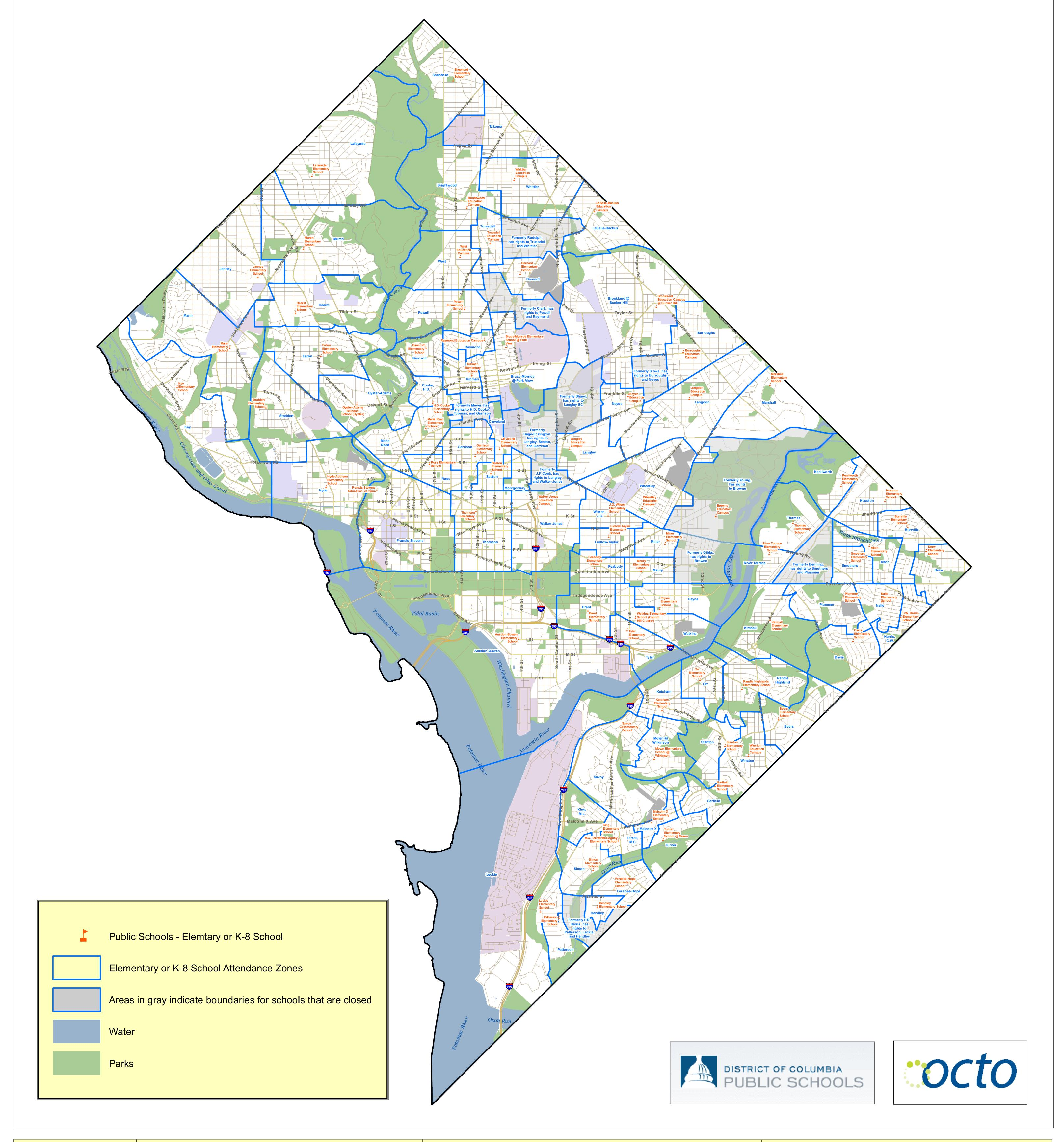
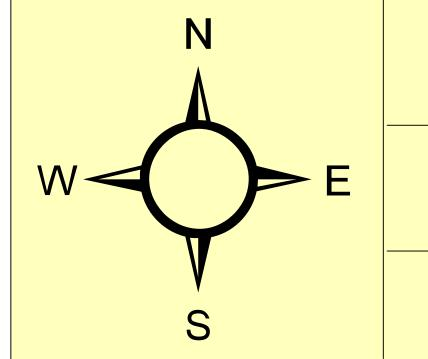


Attendance Zones for Neighborhood Elementary and K-8 Schools

SY 2011-2012







1 inch = 0.4 miles

Scale: 1:26,000

0.45 0.9 Miles

Office of the Chief Technology Officer (OCTO)

Prepared by: DC GIS

Source:

Date: October 25, 2011

Coordinate System:

NAD 1983 StatePlane Maryland FIPS 1900

Information on this map is for illustration only. The user acknowledges and agrees that the use of this information is at the sole risk of the user. No endorsement, liability, or responsibility for information or opinions expressed are assumed or accepted by any agency of the District of Columbia Government.